

# **Ground Penetrating Radar (GPR)**

Frequency range: 10–1000 MHz. Depths: 4–50 m Cost: \$50K and more

## Applications

GPR is used to map geologic conditions that include depth to bedrock, depth to the water table, depth and thickness of soil and sediment strata on land and under fresh water bodies, and the location of subsurface cavities and fractures in bedrock. Other applications include the location of objects such as pipes, drums, tanks, cables, and boulders, mapping landfill and trench boundaries mapping contaminants, and conducting archeological investigations.

## Speed of EM Wave

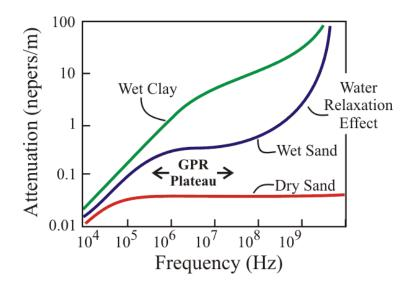
$$c = \sqrt{\frac{\mu}{\varepsilon}} = \sqrt{\frac{\mu_0}{\varepsilon_0}} \sqrt{\frac{\mu_r}{\varepsilon_r}} = c \sqrt{\frac{u_r}{\varepsilon_r}} \propto c \sqrt{\frac{1}{\varepsilon_r}}$$

Material	Relative Permittivity, <i>ɛ</i> r	Pulse Velocities, m/ns	Conductivity, mS/m
Air	1	0.3	0
Fresh water	81	0.033	0.10-30
Sand (dry)	4-6	0.15-0.12	0.0001-1
Sand (saturated)	25	0.0055	0.1-1
Silt (saturated)	10	0.095	1-10
Clay (saturated)	8-12	0.106-0.087	100-1000
Granite (dry)	5	0.134	0.00001
Concrete	5-10	0.134-0.095	
Asphalt	3-5	0.173-0.134	

### **Attenuation and Penetration**

$$\left|E_{r}\right|=\left|E_{0}e^{-\alpha x}\right|$$

 $E_r$  and  $E_0$  are the received and transmitted magnitude of the Electric field of the EM pulse, *x* is the propagation distance, and  $\alpha$  is the attenuation in nepers/m.

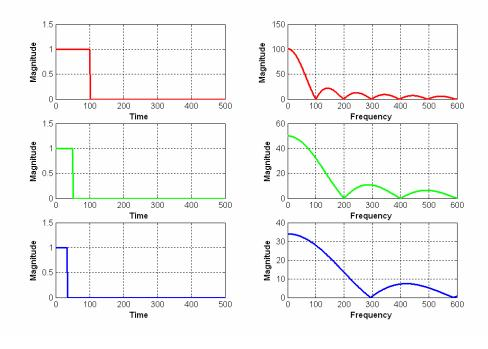


Attenuation in nepers/m of some materials

**Example**. For dry sand the attenuation is about 0.5 nepers/m. Thus, after one meter the magnitude of the EM field has fallen to  $e^{-0.5 \times 1} = 0.61$ . In other words, after one meter the amplitude is  $20\log(0.6) = 4.34$  dB.

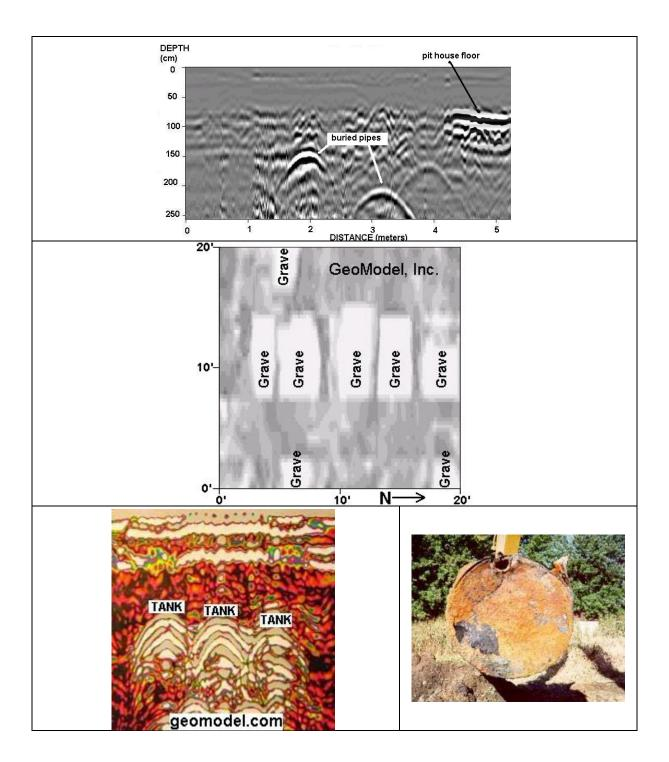
Lowering frequency improves depth of exploration because attenuation primarily increases with frequency. As frequency decreases, however, two other fundamental aspects of the GPR measurement come into play. First, reducing frequency results in a loss of resolution. Second, if frequency is too low, electromagnetic fields no longer travel as waves but diffuse which is the realm of inductive EM or eddy current measurements.

Time-Bandwidth., Spatial Resolution



 $|X(f)| = \tau |\operatorname{sinc}(f\tau)|$ Bandwidth ~ 1/ $\tau$ 

# Sample Measurements



## Sample GPR Systems



#### **SPECIFICATIONS:**

Transmit center frequency500MHz
Average radiated power16mW
Receiver typeEquivalent time sampling
Input noise<10uV RMS
Dynamic Range input120db
Dynamic Range digitized96db
Digital resolution 16 bits
Antenna typeProprietary tapered
impedance travelling wave
Antenna impedance 50 ohms
Antenna VSWR<
System weight 12.5kg

## Websites

http://fate.clu-in.org/GPR\_main.html http://www.du.edu/~lconyer/what\_is\_gpr.htm Ground Penetrating Radar Fundamentals. <u>http://www.geology.ohio-</u> <u>state.edu/~jeff/Library/basics.pdf</u>, and http://diwww.epfl.ch/lami/detec/gprhard.html